

23 November 2020

	Local in				ay (caman	and Shire	5 January	2020)	
	Total				Ci	ty			
	TOtal	Seoul	Busan	Daegu	Incheon	Gwangju	Daejeon	Ulsan	Sejong
New	255	109	4	1	23	1	2	1	0
Cumulative	26,580	7,104	571	7,118	1,103	541	422	123	67
					Province				
	Gyeonggi	Gangwon	Chung- buk	Chung- nam	Jeon- buk	Jeon- nam	Gyeong- buk	Gyeong- nam	Jeju
New	74	11	0	8	9	5	4	2	1
Cumulative	5,676	481	173	708	173	308	1,583	383	46

Local transmission cases as of 0:00 today (cumulative since 3 January 2020)

Imported cases, as of 0:00 today (cumulative since 3 January 2020)

				Region	/Country			Where o	confirmed	Natio	nality
	Total	China	Asia ex-China	Europe	America	Africa	Oceania	Point of Entry	Community	Korean	Other
New	16	0	5	5	3	3	0	5	11	10	6
Tatal	4 4 2 4	27	2,181	786	1,282	130	18	2,115	2,309	2,388	2,036
Total	4,424	(0.6%)	(49.3%)	(17.8%)	(29.0%)	(2.9%)	(0.4%)	(47.8%)	(52.2%)	(54.0%)	(46.0%)

* Asia excluding China: Indonesia 2, Russia 3 Europe: Poland 3, UK 1, Turkey 1 America: US 2, Canada 1 Africa: Morocco 2, Tanzania 1

Case status, as of 0:00 today (cumulative since 3 January 2020)

	•			
	Discharged from isolation	Under isolation	Severe/critical cases	Deceased
As of 0:00 22 November (Sun)	26,466	3,762	87	505
As of 0:00 23 November (Mon)	26,539	3,956	79	509
Difference	(+)73	(+)194	(-)8	(+)4

* Based on case data reported to the KDCA

** Severe/Critical: patients treated with high flow oxygen therapy, mechanical ventilator, ECMO (Extracorporeal Membrane Oxygenation), CRRT (Continuous Renal Replacement Therapy)

X Figures subject to correction based on findings from epidemiological investigations



23 November 2020

Recent major loca	l clusters as of	[:] 12:00 today
-------------------	------------------	--------------------------

Location	Cluster	New cases	Total cases
Seoul Dongjak-gu	Church prayer space	12	13
Seoul Norayngjin	Teaching appointment exam cram school	5	81
Seoul Dongdaemun-gu / Mapo-gu	High school / church	42	76
Seoul Seocho-gu	Sauna	15	56
Seoul Gangseo-gu	Hospital/clinic	6	34
Incheon Namdong-gu	Family/friends	12	57
Gyeonggi Yongin-si	Kids cafe	20	54
Gyeonggi Gunpo-si / Anyang-si	Healthcare facility / care facility	6	171
Gyeonggi Gimpo-si	Singing room	8	18
Gangwon Cheolwon-gun	Military unit	36	37
Jeonbuk Iksan-si	University hospital	7	33
Gyeongbuk Gimcheon-si	Gimcheon University	5	15
Gyeongnam Changwon-si	Social gathering	4	37

* The specific figures may differ from the daily reported statistics or figures disclosed by local municipalities due to factors such as report timing and differences in the time period considered

Weekly risk assessment indicators

		Week 44 (10.25.~10.31.)	Week 45 (11.1.~11.7.)	Week 46 (11.8.~11.14.)	Week 47 (11.15.~11.21.)
Deile evenene	Local	86.9	88.7	122.4	255.6
Daily average confirmed cases (n)	Imported	18.3	21.7	28.1	39.4
commed cases (II)	Total	105.1	110.4	150.6	295.0
Cases with chain of tra under investigation (%)		12.2(90/736)	11.1(86/773)	13.1(138/1,054)	14.5 (300/2,065)
Percentage under mar (Percent of new cases while under self-quara	confirmed	55.7	61.7	58.1	46.9
New clusters		17	15	39	23
Average critical/severe (n)	patients	60	51	54	70
Number of deaths (n)		7	13	15	11
Number of ICU availal	ole	150	137	131	113

※ Figures subject to change upon new findings from investigation

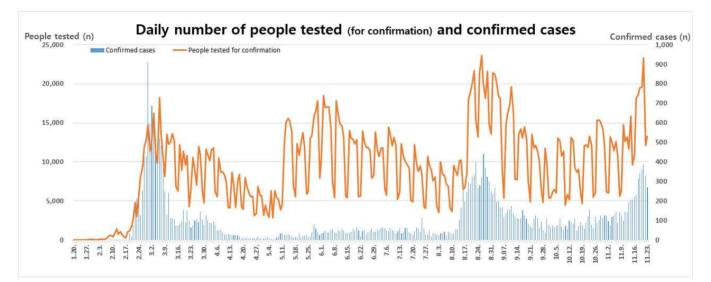


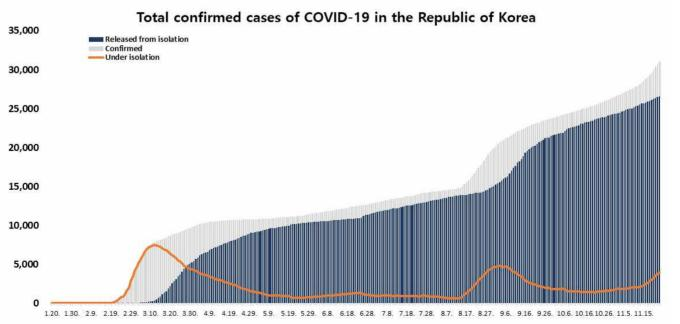
Period			Tested positiv	e (PCR)		Tocting in	Tested negative
(since 3 Jan)	Total	Confirmed	Discharged from isolation	Under isolation	Deceased		(PCR)
As of 0:00 22 November (Sun)	2,908,890	30,733	26,466	3,762	505	54,029	2,824,128
As of 0:00 23 November (Mon)	2,922,135	31,004	26,539	3,956	509	56,455	2,834,676
Difference	+13,245	+271	+73	+194	+4	+2,426	+10,548

Overall case and test status as of 0:00 today (cumulative since 3 January 2020)

* Based on case data reported to the KDCA

** Testing in progress includes number of completed tests with negative results that are being recorded with delays % Figures subject to correction based on findings from epidemiological investigations







23 November 2020

	New	cases			Incidence rate*
Region	Local	Imported	Total cases	(%)	(per 100,000)
Seoul	109	3	7,625	(24.59)	78.34
Busan	4	1	637	(2.05)	18.67
Daegu	1	1	7,215	(23.27)	296.12
Incheon	23	0	1,229	(3.96)	41.57
Gwangju	1	0	615	(1.98)	42.22
Daejeon	2	1	460	(1.48)	31.20
Ulsan	1	0	173	(0.56)	15.08
Sejong	0	1	87	(0.28)	25.41
Gyeonggi	74	2	6,518	(21.02)	49.19
Gangwon	11	1	516	(1.66)	33.49
Chungbuk	0	0	225	(0.73)	14.07
Chungnam	8	1	791	(2.55)	37.27
Jeonbuk	9	0	229	(0.74)	12.60
Jeonnam	5	0	358	(1.15)	19.20
Gyeongbuk	4	0	1,667	(5.38)	62.61
Gyeongnam	2	0	478	(1.54)	14.22
Jeju	1	0	66	(0.21)	9.84
Border Screening	0	5	2,115	(6.82)	-
Total	255	16	31,004	(100)	59.80

Regional distribution of cases as of 0:00 today (cumulative since 3 January 2020)

* Total (cumulative) number of cases reported since January 2020 of region / Population of region (based on resident registration data of the Ministry of the Interior as of January 2020)

* Incidence rate based on the number of confirmed cases with the address of the reporting institution



23 November 2020

		New cases	(%)	Total cases	(%)	Incidence rate* (per 100,000)
Total		271	(100)	31,004	(100)	59.80
Sex	Male	128	(47.23)	14,683	(47.36)	56.77
Sex	Female	143	(52.77)	16,321	(52.64)	62.81
	80 or above	9	(3.32)	1,327	(4.28)	69.87
	70-79	17	(6.27)	2,438	(7.86)	67.59
	60-69	20	(7.38)	4,826	(15.57)	76.07
	50-59	50	(18.45)	5,638	(18.18)	65.05
Age	40-49	49	(18.08)	4,271	(13.78)	50.91
	30-39	41	(15.13)	3,930	(12.68)	55.78
	20-29	41	(15.13)	5,921	(19.10)	86.99
	10-19	21	(7.75)	1,776	(5.73)	35.95
	0-9	23	(8.49)	877	(2.83)	21.14

Confirmed cases by gender and age group

* Total (cumulative) number of cases reported since January 2020 by sex and age / Population by sex and age (based on resident registration data of the Ministry of the Interior as of January 2020)

		Deaths by	gender a	nd age group		
		New deaths	(%)	Total deaths	(%)	Case fatality rate (%)
Total		4	(100)	509	(100)	1.64
Sex	Male	2	(50.00)	267	(52.46)	1.82
Sex	Female	2	(50.00)	242	(47.54)	1.48
	80 or above	1	(25.00)	255	(50.10)	19.22
	70-79	2	(50.00)	163	(32.02)	6.69
	60-69	0	(0.00)	61	(11.98)	1.26
	50-59	1	(25.00)	24	(4.72)	0.43
Age	40-49	0	(0.00)	4	(0.79)	0.09
	30-39	0	(0.00)	2	(0.39)	0.05
	20-29	0	(0.00)	0	(0.00)	0.00
	10-19	0	(0.00)	0	(0.00)	0.00
	0-9	0	(0.00)	0	(0.00)	0.00

Deaths by gender and age group

* Case fatality rate (CFR) = Number of deaths / Number of confirmed cases x 100



23 November 2020

			A	GE DIS	STRIBU	TION C	OF SEV	ERE/CR	ITICAL	CASES				
	11.10.	11.11.	11.12.	11.13.	11.14.	11.15.	11.16.	11.17.	11.18.	11.19.	11.20.	11.21	11.22	11.23
Total	54	49	53	50	54	56	55	60	67	79	84	86	87	79

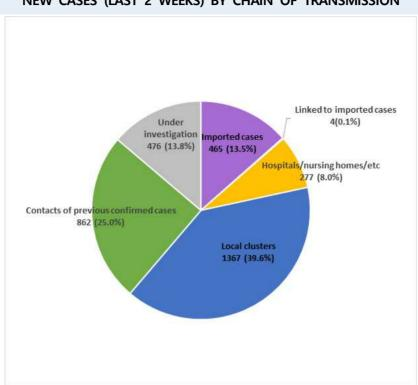
	Severe/Critical	(%)
Total	79	(100.0)
80 and above	20	(25.3)
70-79	26	(32.9)
60-69	25	(31.6)
50-59	3	(3.8)
40-49	4	(5.1)
30-39	1	(1.3)
20-29	0	(0.0)
10-19	0	(0.0)
0-9	0	(0.0)

* Severe/Critical: patients treated with high flow oxygen therapy, mechanical ventilator, ECMO (Extracorporeal Membrane Oxygenation), CRRT (Continuous Renal Replacement Therapy)

* ICU treatment is decided based on the need for intensive care based on factors such as clinical condition and presence of any underlying medical condition and may differ from severe and critical case classification criteria. The number of severe/critical cases may not match the number of patients in ICU.



23 November 2020



IMPORTED CASES (n) China Asia excluding China Africa Europe Americas 🔳 Oceania 3 22 4 20 18 2 1 11 ş 100 100 W23 W24 W25 W26 WAS W12 W22 W27 W28 W29 WA2

NEW CASES (LAST 2 WEEKS) BY CHAIN OF TRANSMISSION



23 November 2020

REGIONAL DISTRIBUTION AND EPIDEMIOLOGICAL LINKS OF CONFIRMED CASES

Region	Total	Imported cases	Sub- total	Cli Shin- cheonji cluster	Usters Other local clusters	Imported related	Other*	Under investigation	New cases	Other major clusters
Seoul	7,625	521	4,140	8	4,053	79	1,592	1,372	112	 Past large clusters: Sarang Jeil Church (1173) Aug 15 Seoul rallies (650) Nightclubs (277) Yongjin Woori Jeil Church (221) Richway (210) Guro-gu call center (170) Coupang fulfillment center (152) Gwangju door-to-door sales (150) Newly planted churches group (119)
Busan	637	66	431	12	364	55	77	63	5	
Daegu	7,215	97	5,425	4,512	907	6	938	755	2	
Incheon	1,229	126	791	2	780	9	169	143	23	
Gwangju	615	74	453	9	438	6	48	40	1	
Daejeon	460	38	275	2	273	0	92	55	3	
Ulsan	173	50	84	16	64	4	23	16	1	
Sejong	87	20	52	1	50	1	11	4	1	
Gyeonggi	6,518	842	3,754	29	3,657	68	1,113	809	76	
Gangwon	516	35	344	17	326	1	82	55	12	
Chung- buk	225	52	98	6	85	7	50	25	0	
Chung- nam	791	83	454	0	453	1	155	99	9	
Jeonbuk	229	56	105	1	104	0	46	22	9	
Jeonnam	358	50	225	1	222	2	57	26	5	
Gyeong- buk	1,667	84	1,227	565	662	0	212	144	4	
Gyeong- nam	478	95	324	32	289	3	25	34	2	
Jeju	66	20	16	0	15	1	22	8	1	
Ports of Entry	2,115	2,115	0	0	0	0	0	0	5	
Total	31,004 (%)	4,424 (14.3)	18,198 (58.7)	5,213 (16.8)	12,742 (41.1)	243 (0.8)	4,712 (15.2)	3,670 (11.8)	271	

* Includes contacts of confirmed cases

X The interim classification is based on the reporting location, which may change depending on further epidemiological investigation.